




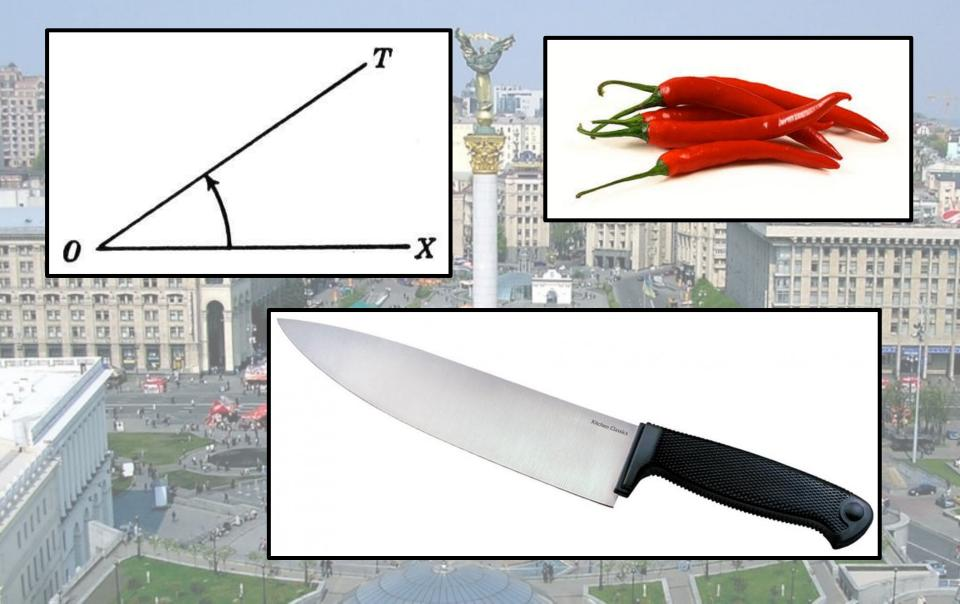
## **Water bodies**



### **Division**



### The bitter




### **Thunderstorms**



## **Showers**



# Severe frosts



#### The geographical location



It borders on Russia, Moldova, Romania, Hungary, Slovakia, Poland and Belarus. We live in Ukraine. The territory of Ukraine is about 603,700 thousand square kilometers. The country is situated in the centre of Europe.




#### The Mountains





We find the Carpathian Mountains with the highest peak Hoverla (2,061 m) in the west of Ukraine. There are the Crimean Mountains with the highest peak Roman-Kosh (1,545 m) in the south of Ukraine



#### Water bodies

Ukraine is washed by the Black Sea and the Sea of Azov in the south. The main ports are Odesa, Kherson, Mykolayiv and Sebastopol.







There are a lot of rivers in Ukraine. The largest rivers are the Dnipro, the Dniester, the Danube, the Southern Buh, the Siversky Donets and the Tysa







Also there are a lot of lakes on the territory of Ukraine. The largest fresh-water lakes are Lake Yalpuh and Lake Svytiaz.





#### The Administrative Division

Ukraine consist of 24 regions and the Autonomous Republic of Crimea.





In general the country's climate is moderately continental.



Summer is quite hot and dry, with occasional showers and thunderstorms.



Winter without severe frosts.



